

Supin Yoder

Travel Demand Forecasting and GIS Specialist FHWA Office of Planning



U.S. Department of Transportation
Federal Highway Administration



Background

Tool Goal

Develop equity tools that Divisions, states and MPOs can rapidly use

Requirements for Project Tool

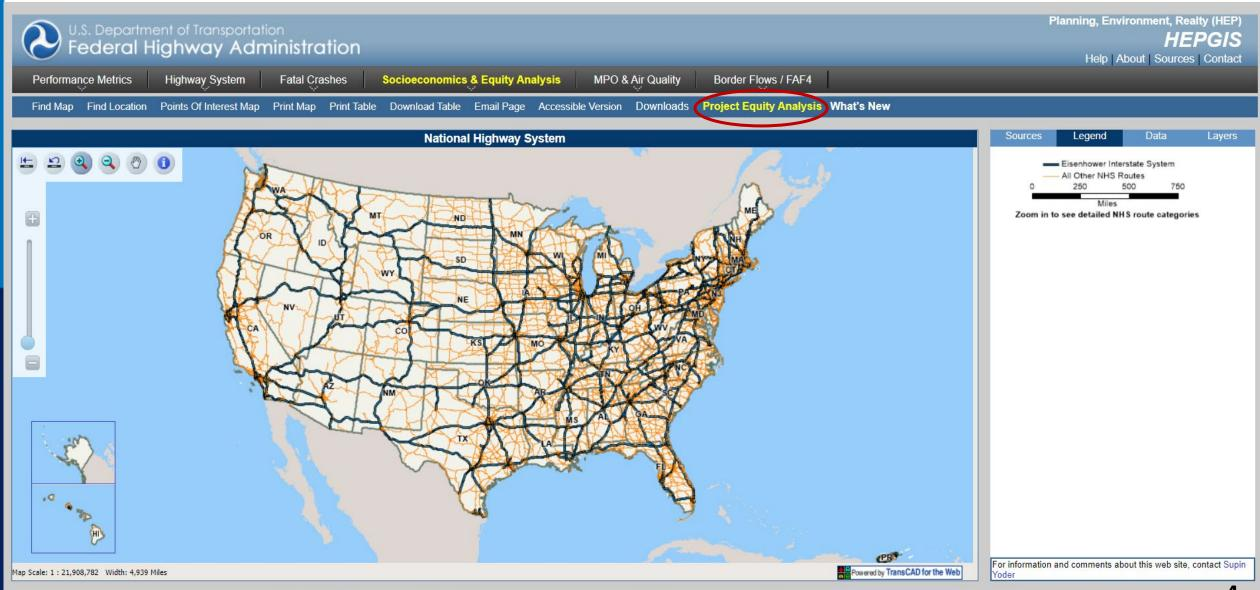
- Equity analysis tool for project development
- Ability to Identify project impact on marginalized populations
 - Title VI Race, Color and National Origin
 - Environmental Justice (EJ) Minority and low-income populations
 - Limited English Proficiency (LEP)
 - Disadvantaged population identified in the Executive Order 13985
- Simple and easy to use
- Tool accessibility

Development & Implementation

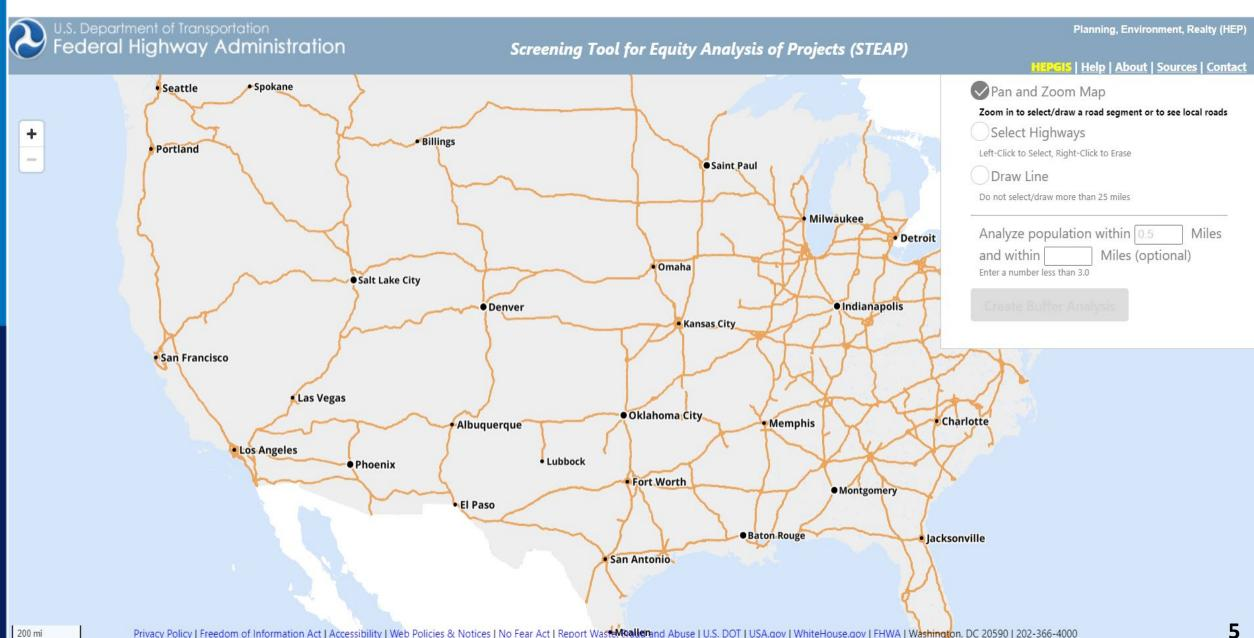


- STEAP Screening Tool for Equity Analysis of Projects
 - <u>Purposes</u> Permits rapid screening of project locations anywhere in the US
 - <u>Easy to use</u> Graphic user interface
 - Users can specify project locations on the map
 - No longer require GIS specialists to perform project buffer analysis
 - <u>Project Equity Analysis Report</u> Generate easy-to-read reports
 - Including Title VI and EJ population summaries surrounding the project locations
 - Containing up to two buffer analysis reports
 - Tool Accessibility Web application, extension of HEPGIS public website

Extension of HEPGIS Public Website



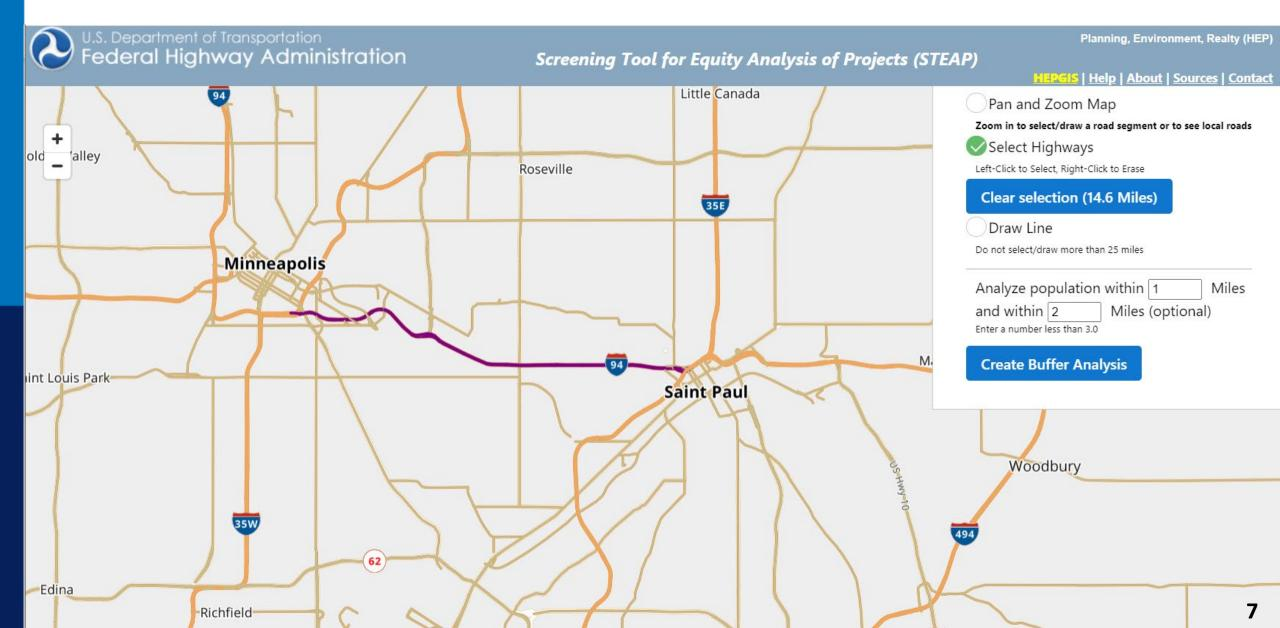
STEAP User Interface



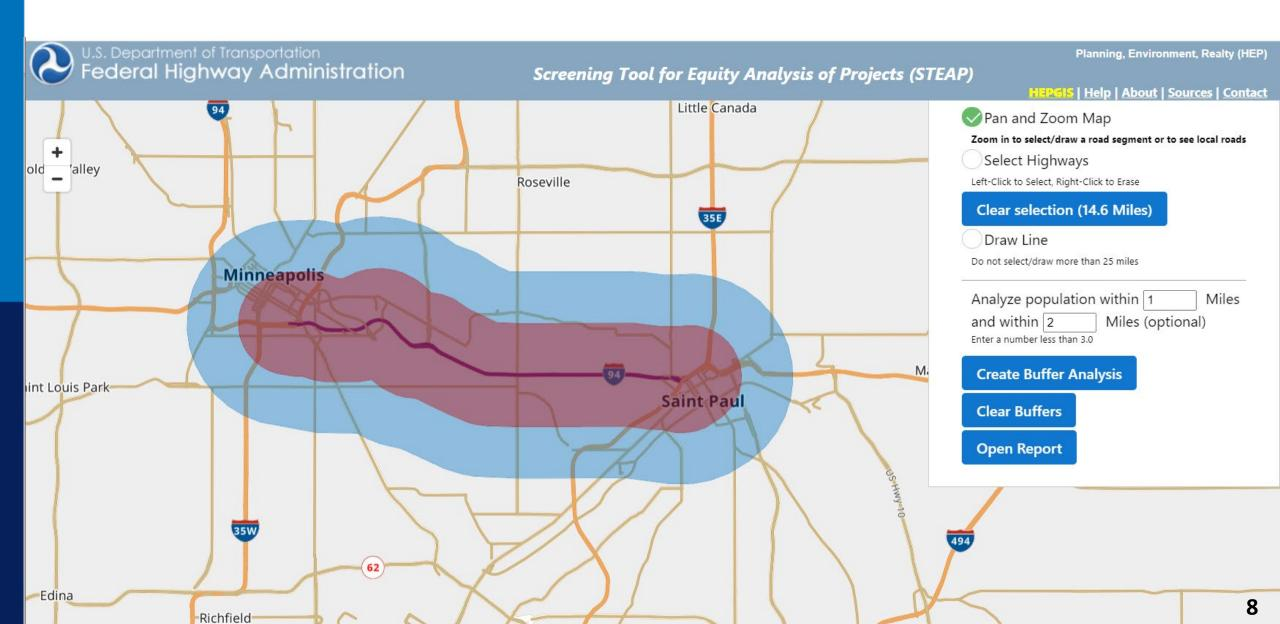
Zoom to Project Locations



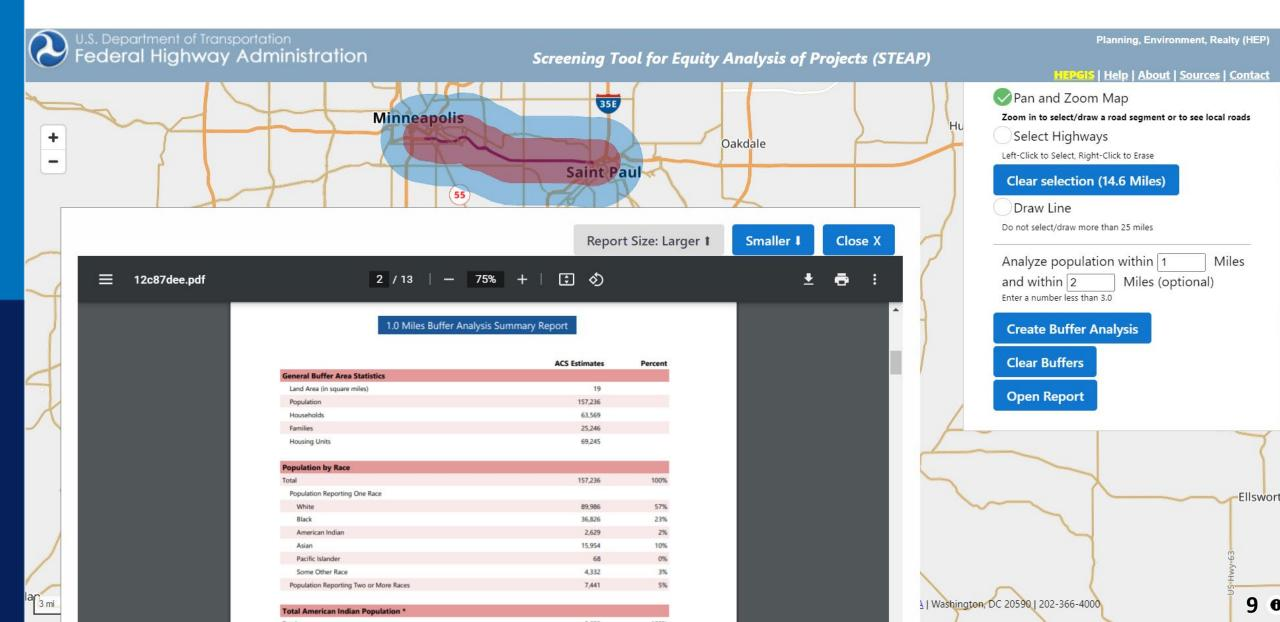
Selecting Roadways



Specify Project Buffers



Generate Project Equity Analysis Report







- Title VI
 - Race, Ethnicity & Foreign-born population
- Environmental Justice (EJ)
 - Minority population
 - Low -income persons
 - Poverty by race and age
- Limited English Proficiency (LEP)
- Other Population Characteristics
 - Age & gender
 - Education attainment
 - Unemployment status
 - Veterans & disability status
- Household Characteristics
 - Household structure
 - Housing affordability
 - Vehicle ownership
 - No computers & no internet connection

STEAP Live Demo

https://hepgis.fhwa.dot.gov/





STEAP Benefits

Implements Executive Order 14008

• Sec. 222 (a) calls for the creation of a geospatial Climate and Economic Justice Screening Tool and interactive maps highlighting disadvantaged communities

Supports project pre-screening

- Identifies the size of disadvantaged populations and their characteristics
- Evaluates impact of right-of-way acquisition on marginalized populations
 - When using buffer size of 0.1 mile (500 feet) to generate the project equity analysis report
- Assesses if project disproportionately affects vulnerable populations
- Develops meaningful public engagement plans
- Influences project scoping and alternatives development

Effective use of federal resources

• Division staff can perform project Title VI & EJ Analysis without the need for GIS specialists



Thank You

Questions or feedback, please contact

Supin Yoder
Travel Demand Forecasting and GIS Specialist
FHWA Office of Planning
Supin.Yoder@dot.gov
312-257-6356